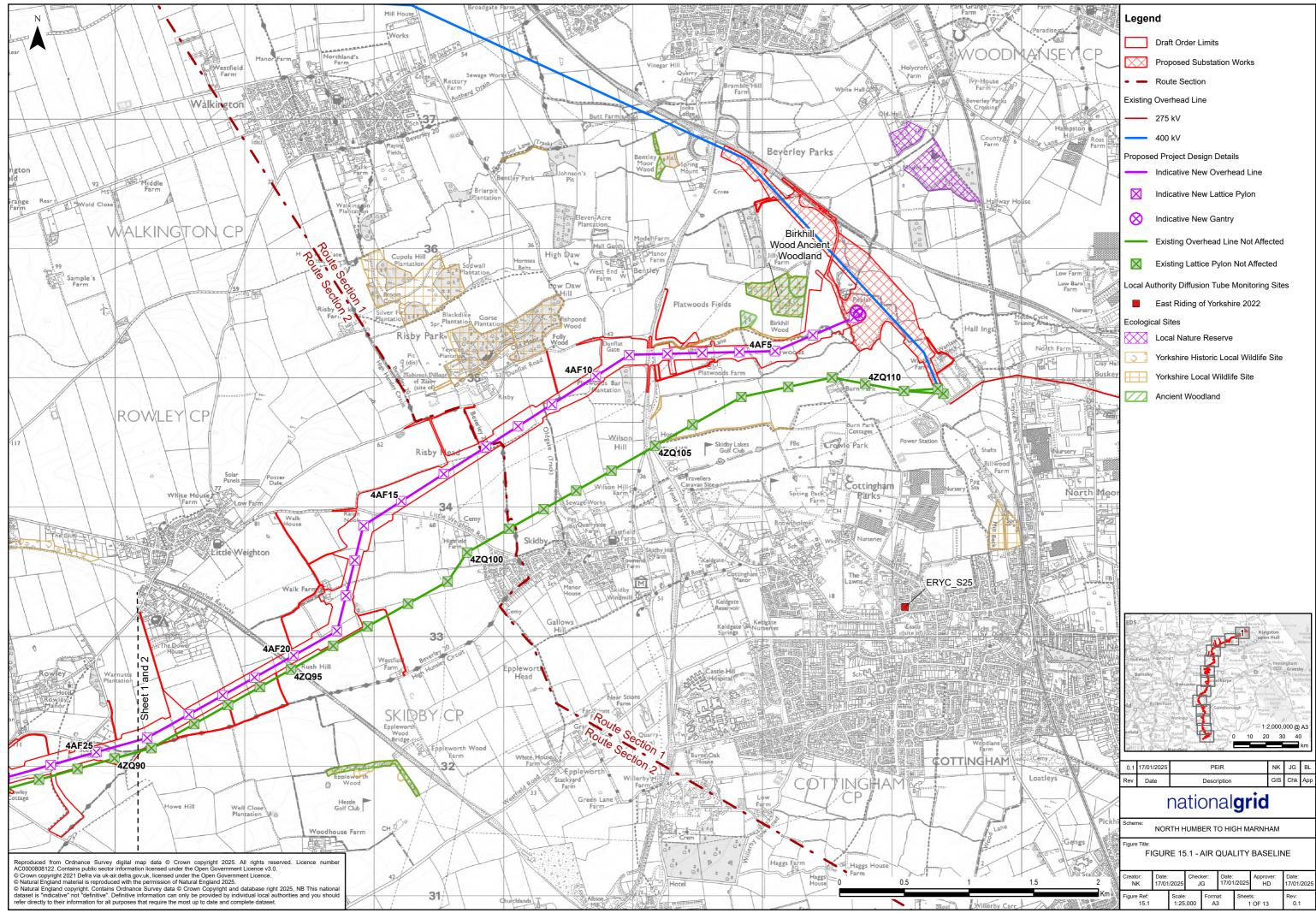
Preliminary Environmental Information Report

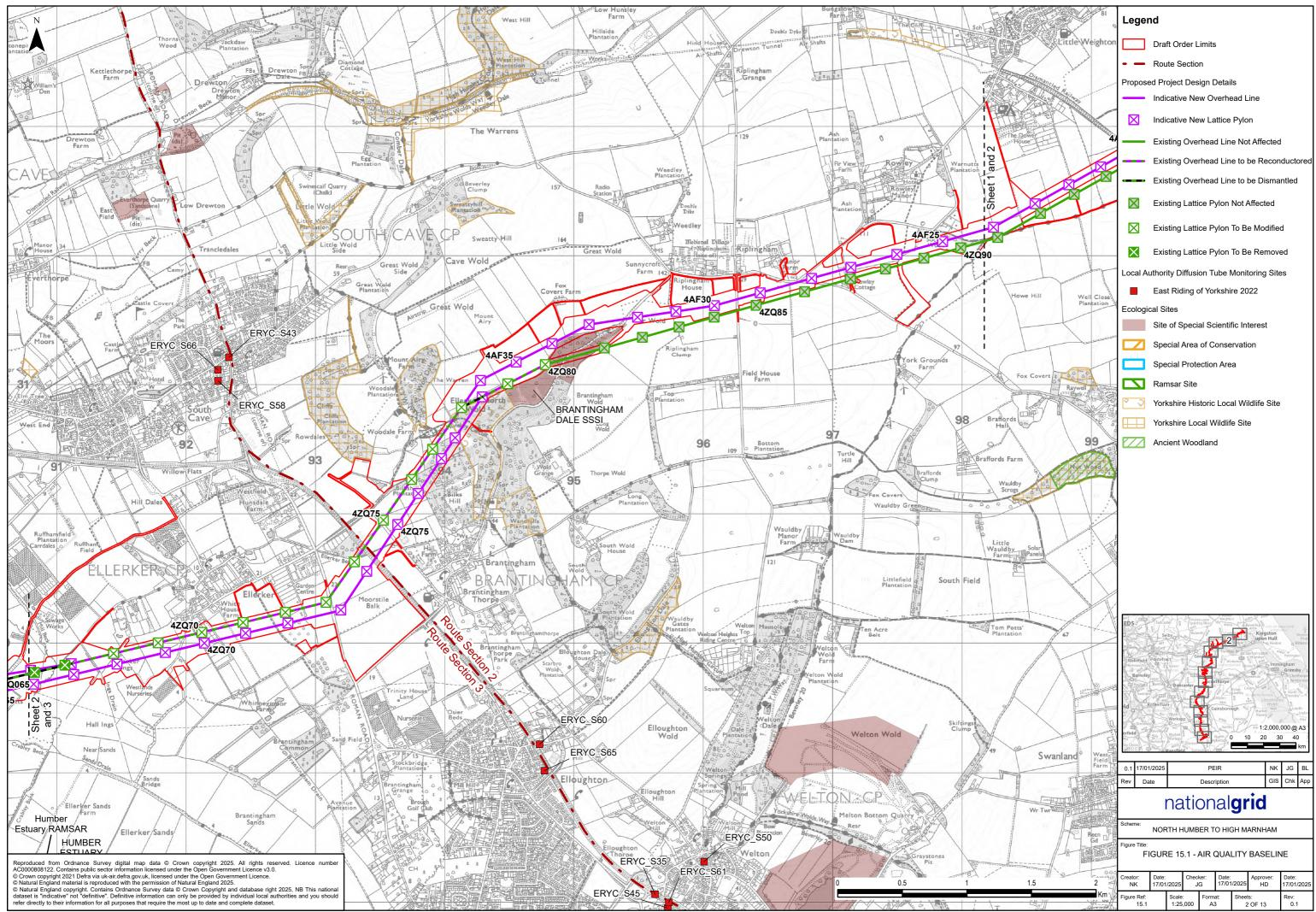
Volume 2: Chapter 15 Figures February 2025

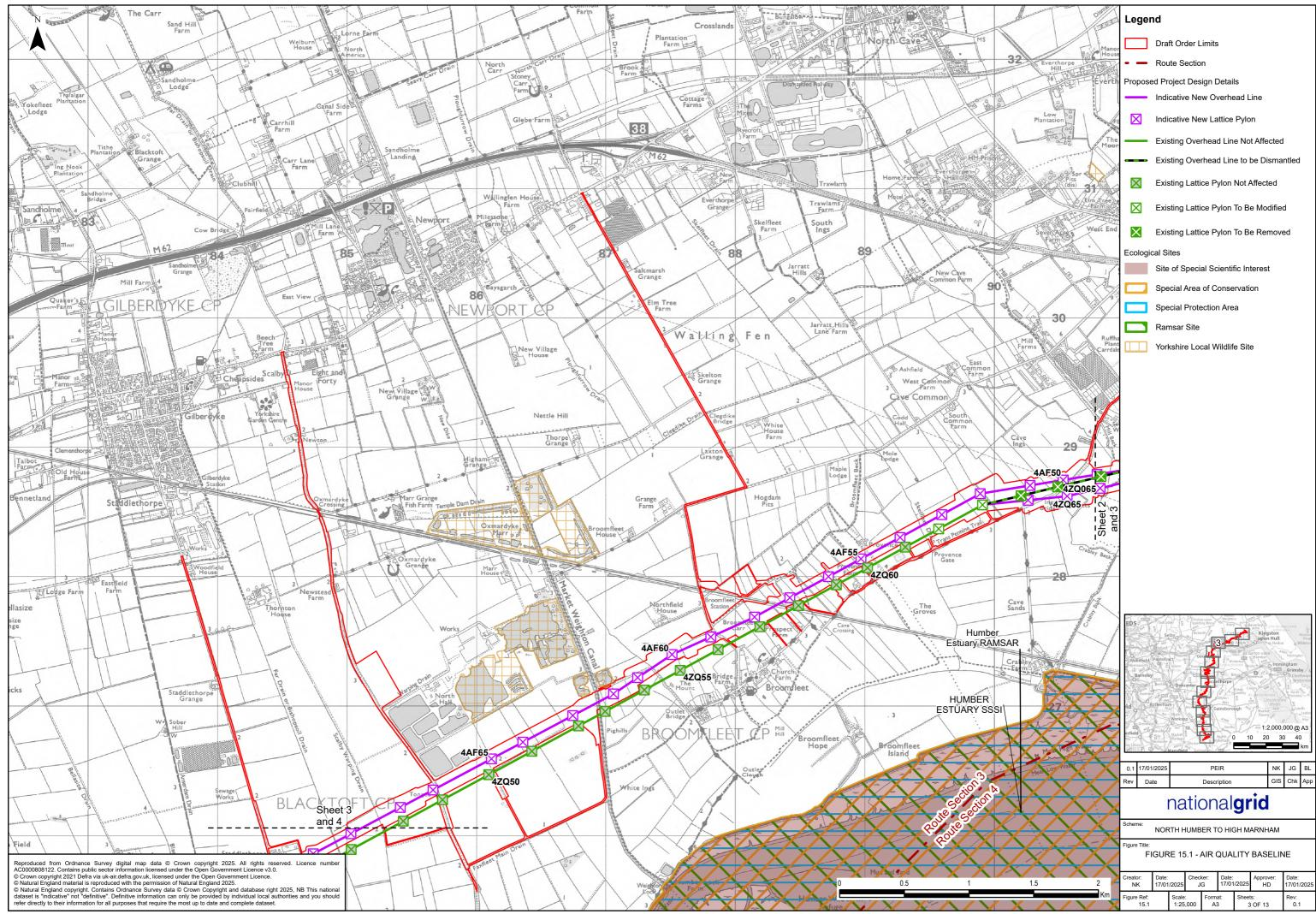
The Great Grid Upgrade

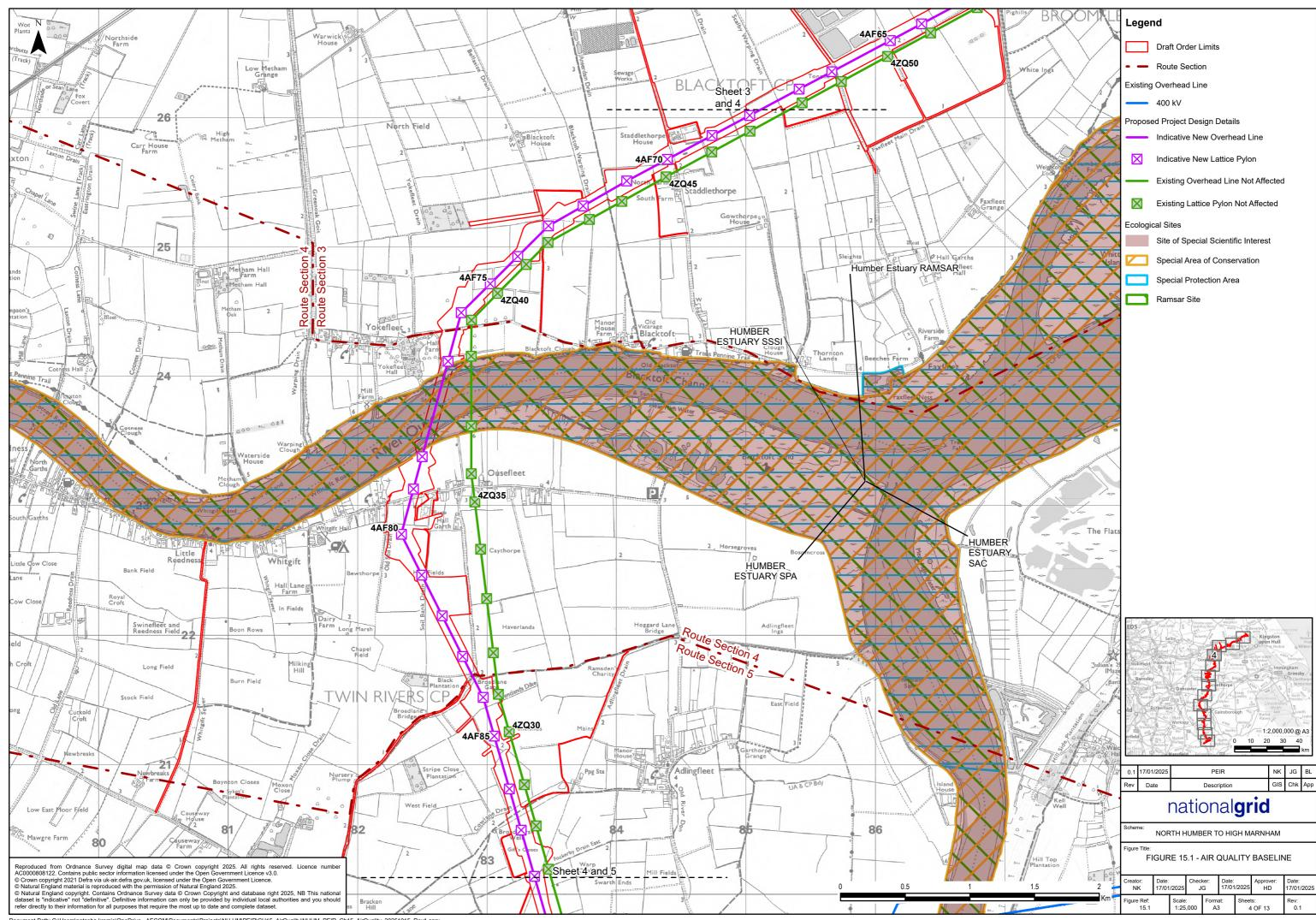
North Humber to High Marnham





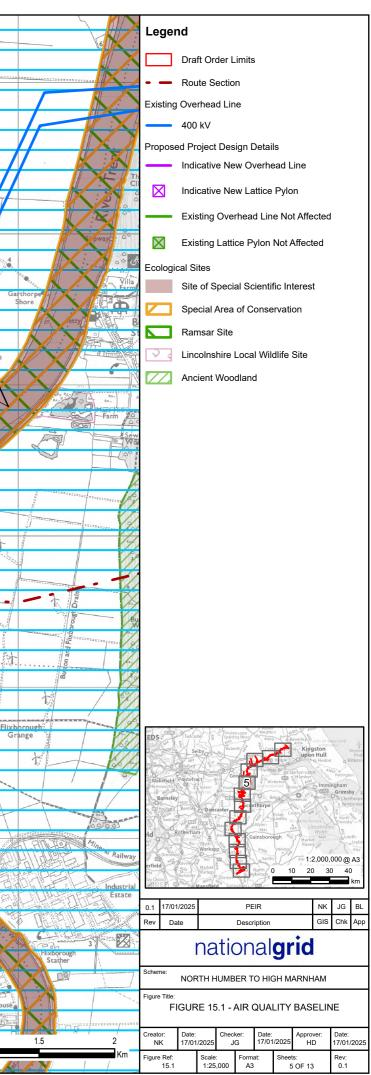




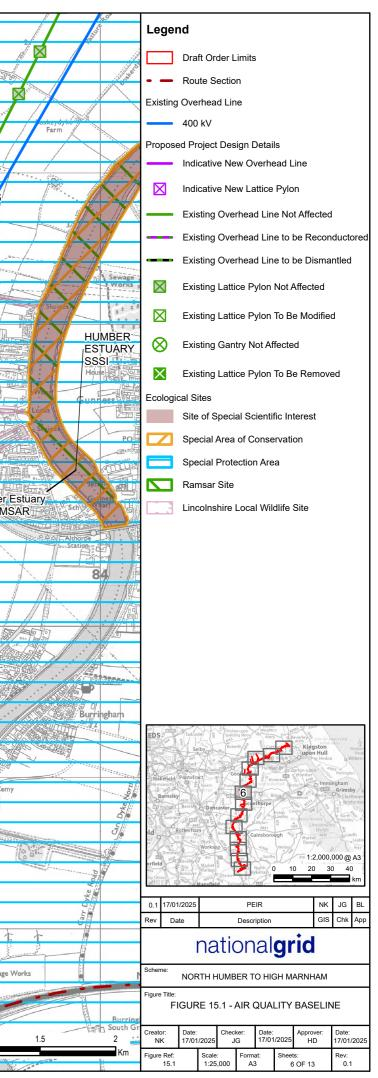


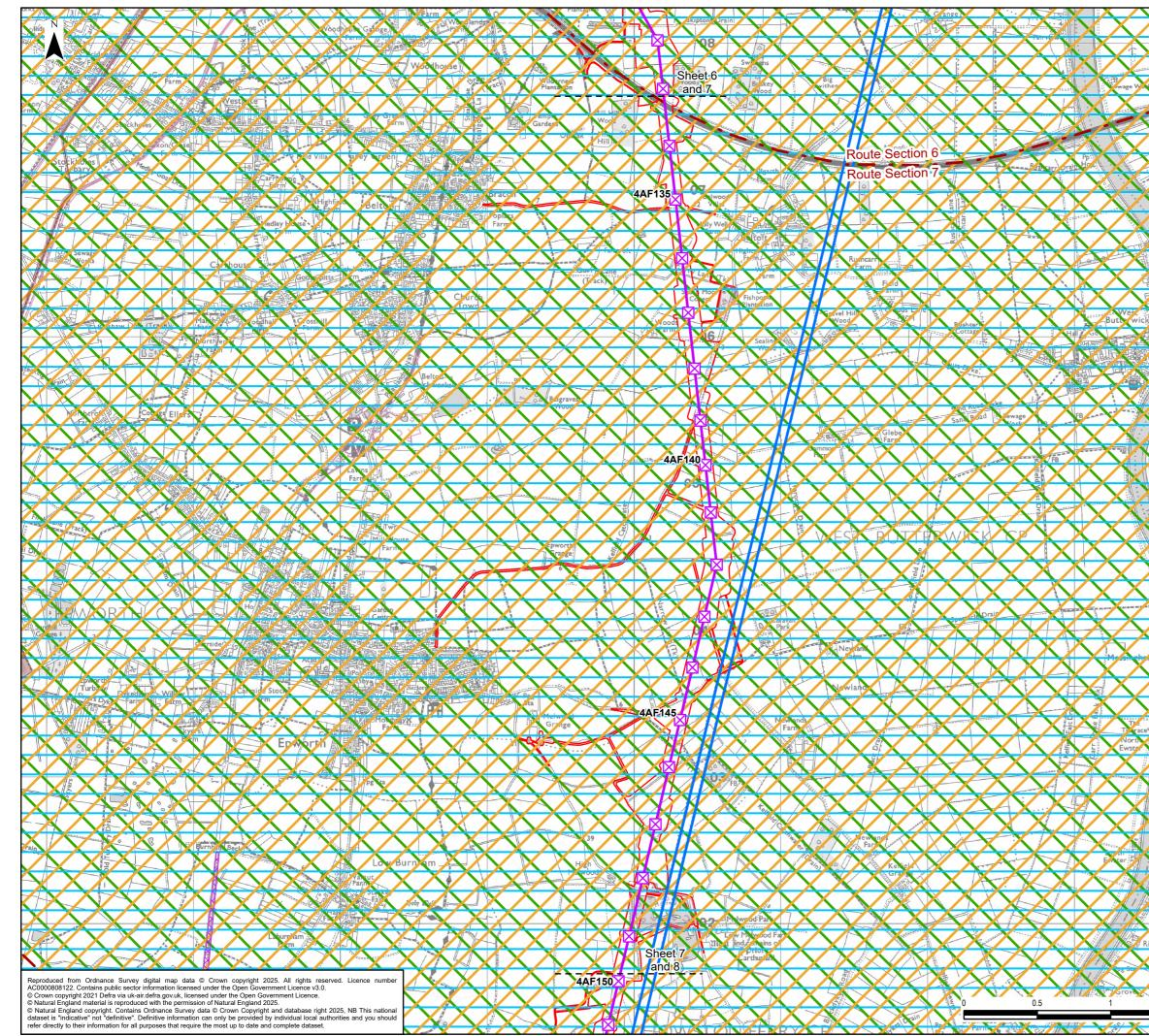
Document Path: C:\Users\natasha.kremis\OneDrive - AECOM/Documents\Projects\NH-HMPEIR\CH15_AirQuality\NHHM_PEIR_Ch15_AirQuality_20251015_Rev1.aprx

High West Moor Field	Plawgre Parmi 80			A Yen	(In East		(D
N	High A C		2	/83	Fockerby 24111 21		
	High East Moor Field	Ousefleet Cottages			Sheet 4 and 5	Mill Fields	
DIKE	20						
	the Causeway Fa	Stonecro	ss Hill Hane	λ	r skorby Drai	n	
ESS CP	Highfields	Prain	Cowlane Or Co		K Conterby Dia		
3	Parm Park Pasture Lane (Track)		Intakes	2 Willowbank		Nessfield	by IVess lan
Marshland	Park Grounds Ousefleet Pasture	Pasture Farm	la /	Bank	4ZQ25		
Step 1	Farm	CONTROL OF	Alex Storain	Wille 4AF90		Garthend Closes	Manor
Re				ATT		Fockerby	rarm in
$\land \neg \uparrow$	Whitgift Pasture	Adlingfleet Ad Grange C	dlingfleet Common	Pas		File Hall	A DITT
	2/1 19	X	lin	- Tatte	J X	MARINES	Marsh 3 All House All Shore D
Pastore	El Sub String Wind Farm	Send Adurencer in	Fockerby	- ar Bol		Garthorpe	And the second
Farm		HI	Common	East			
	2/5	and House		Jam	- YIX	³ GARTHOI	Sov Co Humber
	Outsfleet Moor		1	East		FUCKET	Estuary RAMSAR
	Adlingfleet Sandbark		- Jain	1			IT L MA
	Fockerby Fockerby	Purstory	all ends	Haldenby Hall			HUMBER Waterto
Whitesitesiteor		Purgatory		V Stars of the To			
	Home in the state state for a state stat	Common	Haldenby U Grange		4AE95	4ZQ20	
		Boligane		Road Trice	1	H ON	
A A A A A A A A A A A A A A A A A A A	Haldenby Moor		Station House	Mill City P	Water Tower		
2	Eastoft Moor Drain / 5		"min.	XHouse	Tankan and the		
			Route Section	5			
			Route Section	6			
		1		Sch	A .		3
	John / 1		Park The Flats Ludding			XX	
	Hoor Hot	Bully Field to	Flats Ludding			Works	
	Eastoft Set Set Fam	Office and the second	Haldenby	4) College	M	lered the Rd	
Constable D			Lodge	Farm			
Cabi Orain	Eastoft						
			F I F	Farm	4AF10		
			Haldenby Ness	ligh		4ZQ15	
X	Eastoft Carr	Drain 4		idge Starte House	Huo		
XX	Milking Lan	Drain		Jul Construction	Idding	tley	
1 198	Bridge House	Offer Mail	The	SIN MARK	ofts-L	Livthor C Kenne	rpe L
Har D	Grange A to A	Partial Antimit			Ame	6	
12 J2 W	Vest Ings	Drama Contraction	LUC (AAF105				
Diam	Slate House	Le Cert			:		
and the state							
	1000	Carr Bi House			······	B	
	Rôte Cottage Farm			2		kerdik	
	A Pademoort		Baupers		Pasture Farm		
	Learn AAF		00 003		AN		
Drain	3.00		0.000	Vvarpiano Farm	4ZC	210 Pasture Lane 18: 00 2	Малог House
Ly all		H H H		Farm	3		Farm
	Sheet 5	Poplar Farm				a priddle mad	
	and 6	Farm			1 3	the second se	Amcotts
	ey digital map data © Crown copyright 2025. All rights reserved. Licence number ctor information licensed under the Open Government Licence v3.0.			3		Or Va	Trent Side
© Crown copyright 2021 Defra via uk © Natural England material is reprodu	k-air.defra.gov.uk, licensed under the Open Government Licence.	ELT IS		Amcotts		Jer 18	0.5 1
© Natural England copyright. Contain dataset is "indicative" not "definitive".	ins Ordnance Survey data © Crown Copyright and database right 2025, NB This national ". Definitive information can only be provided by individual local authorities and you should all purposes that require the most up to date and complete dataset.	Re la company and a company a		Grange			
relef directly to their information for a	in purposes that require the most up to date and complete dataset.	54	semprenetal C		1 1		




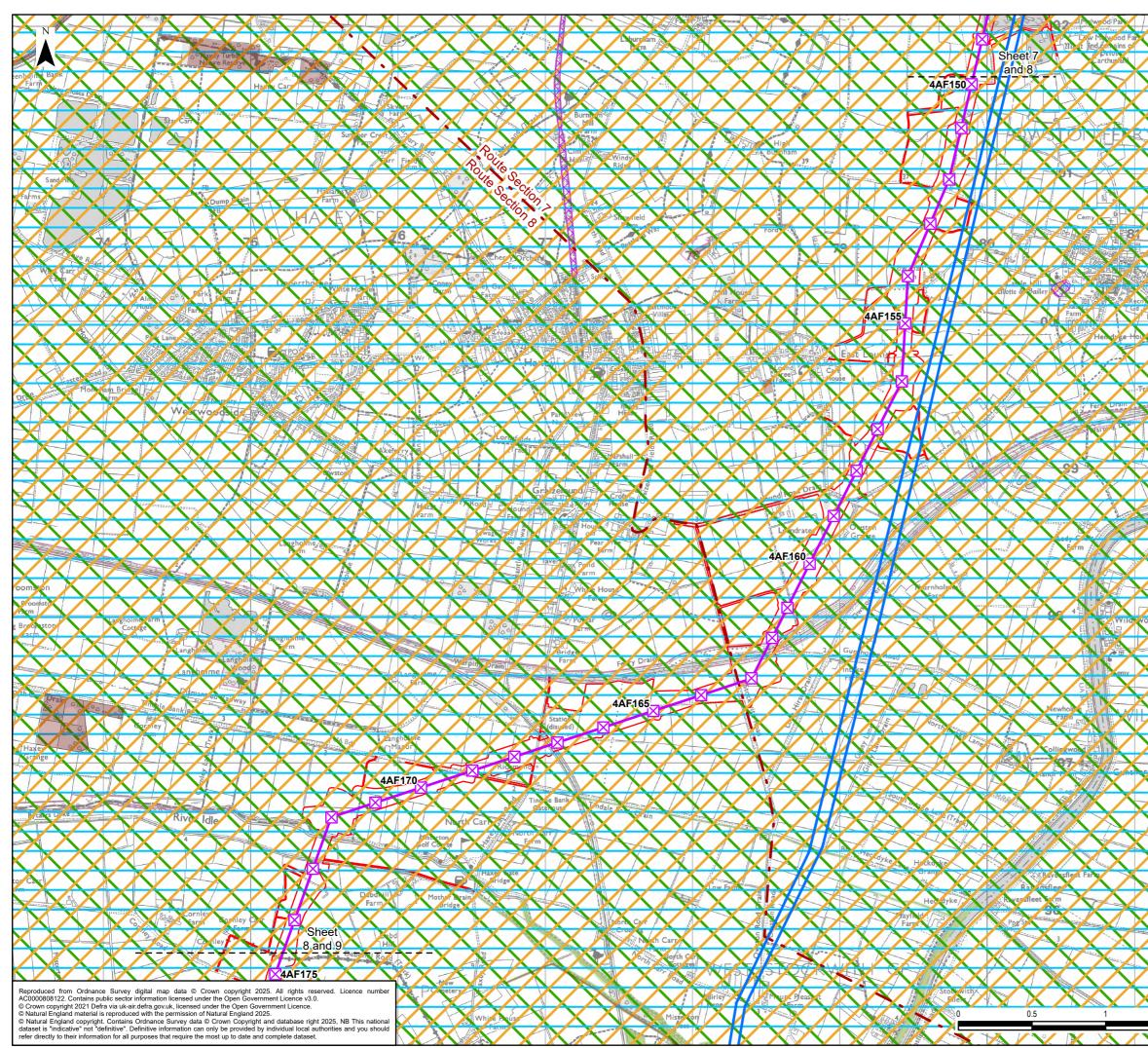
0 N 1 0		St	neet 5 and 6		
		Poultry			
			Gran Contraction of the second	e la	Amcotts
	CROW-F	ND FAILAND CP	4AF115		
Pony Farm Bridge	Water	Violet Hill Meadow Mill			+
		55 Farm 151 Farm Grange	2		A CONTRACTOR OF
Marsheate					T T
Old River of State			Crowle 13		
				Eastoft Moors Drain	2/ North Moor
		Bewcarrs Drain			At Parm
	antreof as	Beween		Kead	by Warrie M
Od Cora - Od Wood				s t t	Sewer Drain
Movicos	Park	ZDA115	4AF119XS Ealand	10/1	
Farm	School W. Seauce	ZDA115		1 100 00 00 0 0 0 0 0 0 0 0 0 0 0 0 0 0	
Farm	School & Sch	arms Drain		ZDA125	
Godnow Bridge	Tetiley Hall of		4AF121 C Eatland of Grange of per		
Swine-bridge	Tetler	Ealand	outh M		Keedby
Julie Didde	Holiday Park		Ne	Prifrey	th Yorkshire Navigation Vason
A look of the second of the se			Ealand in Lorth Soak D Warpings_ht	rain Sherris an Stainforth an	
Sand Hall		CROWLE BORROW	Warpingshi'		
Farm Sand Hall	Crowle 1	SSSI	South 11	Keadb	Y A
Brunyen is	Bridge	Farm Curlews			RAMS
Urain Lingh	ngine 0 3 0 0 0 0 0 0 0 0 0 0 0 0 0 0 0 0 0				
76		Boldic lines	80	81 1	entra de la companya
7	7 Golf Club Con	4	AF125		82 AL PHORE CP
	Belton	ittle			AUTIONEL
5				Farm L	
		Isle o	f Atholme		Hop Close
	Folly Drain	Peatlands Way			
rain Q	Mosswoo		Plantation		Althorpe
		Manor	Cher State North Moor		White House De
	Canada Cana		Chys Station		
	Resr Farm	rain		Folly Drain	
Farm .	M 180 5	2 BE			Derrythorpe
	Commo ··································			Prig Drain	
Paulan P	Lane (rack)	Route Section	4AF130 VI C2 Far		Desmuticence :: Poplars
		Route Section 6 ocked	at Wood	m 2 Moody Drain	Derrythorpe Common
Norks 12 How on	act rollary	H G E Woodhouse	Dog Horse of Plantation		Beltoft
	yine (frae Woodhouse Gyan	Woodlandshi -	Skiptons I	Drain	
cs 4 ³ Bridge					
Cross Party Contract		Woodhouse	Wilderness Sheet 6	Swithens	
Farm	Vestgate	of orange	Plantation	Big Wood Wood	Sewage
Common/		Green Contraction	remple Wood		
AC0000808122. Contains public sector information licensed und © Crown copyright 2021 Defra via uk-air.defra.gov.uk, licensed u	under the Open Government Licence.				nfield
dataset is "indicative" not "definitive". Definitive information can	© Crown Copyright and database right 2025, NB This national only be provided by individual local authorities and you should	Sen Company and the second sec		A Moo	nfield 0 0.5 1
refer directly to their information for all purposes that require the				Farm	




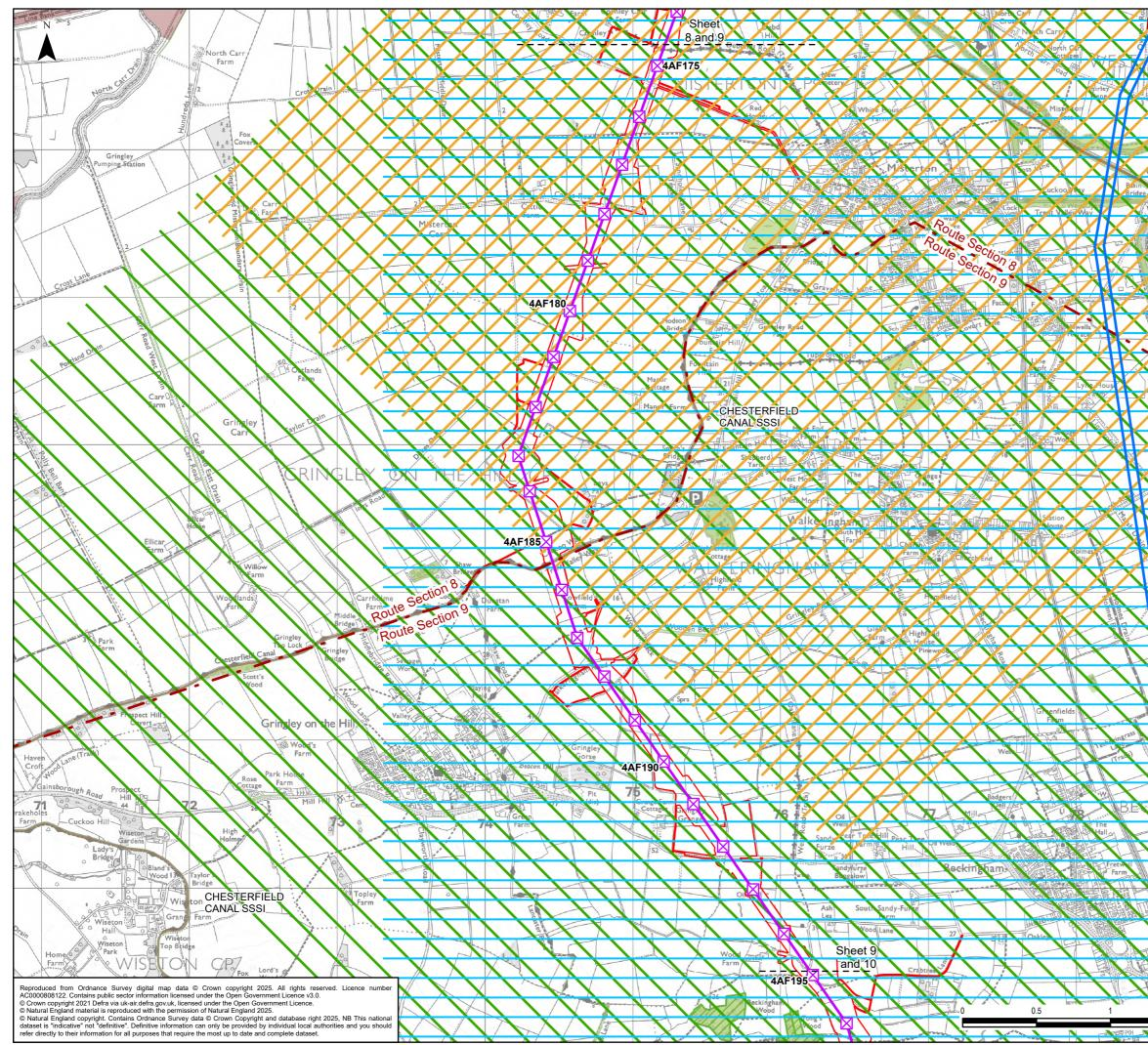


Document Path: C:\Users\natasha.kremis\OneDrive - AECOM/Documents\Projects\NH-HM/PEIR\CH15_AirQuality\NHHM_PEIR_Ch15_AirQuality_20251015_Rev1.aprx

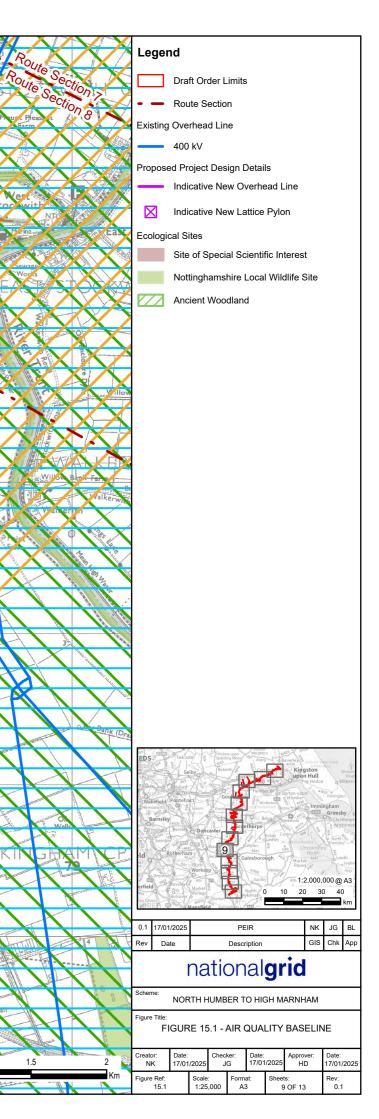


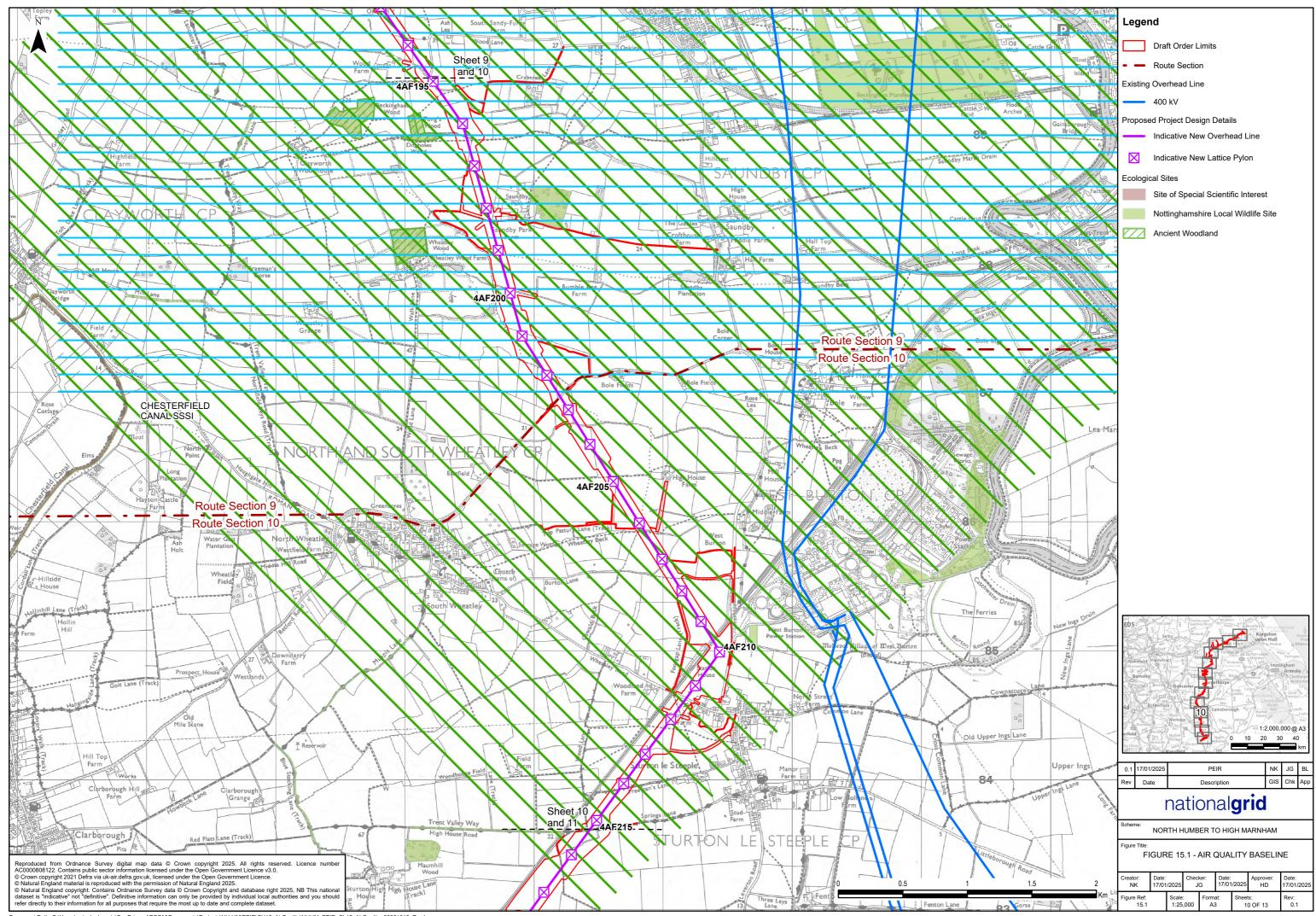


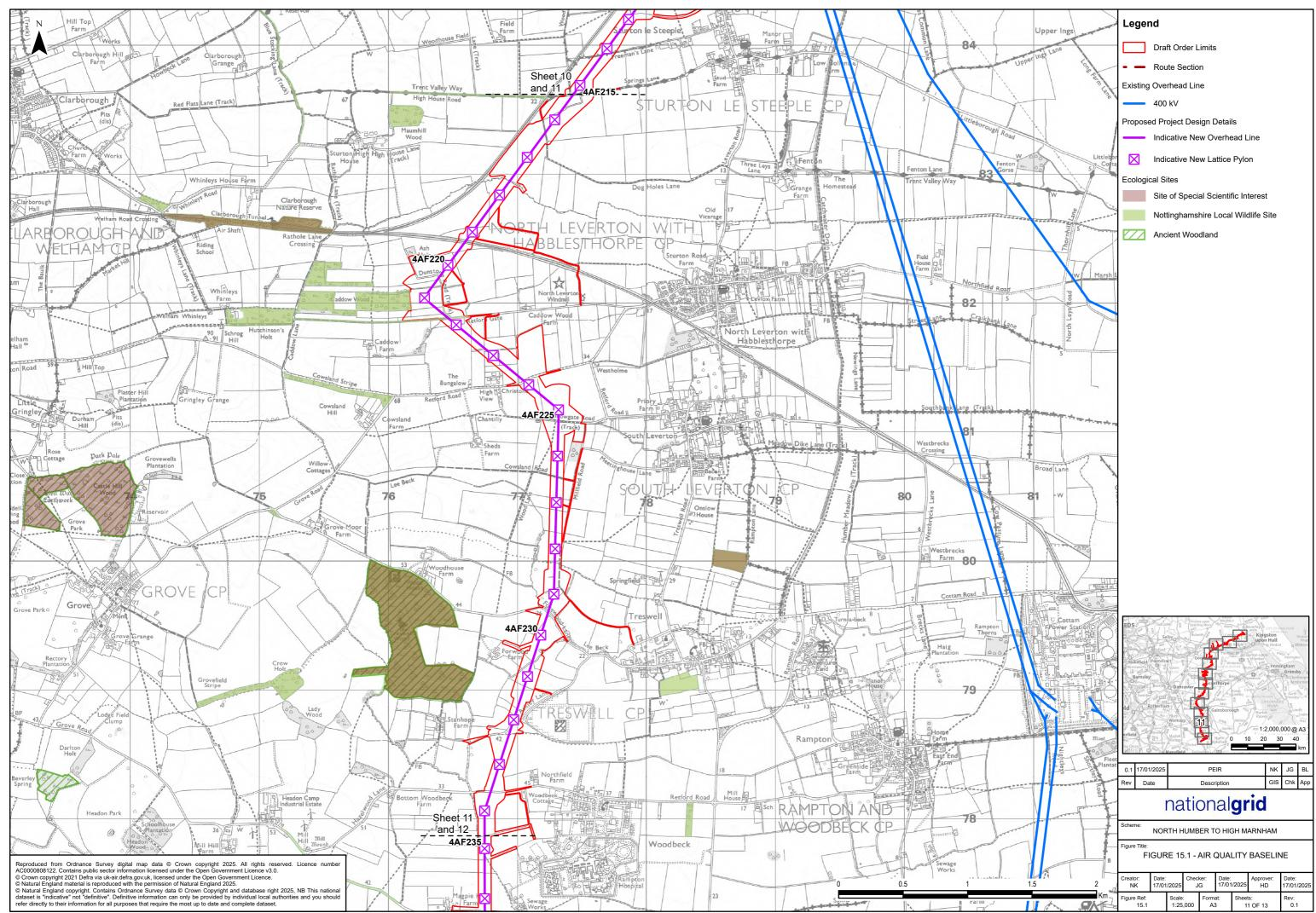




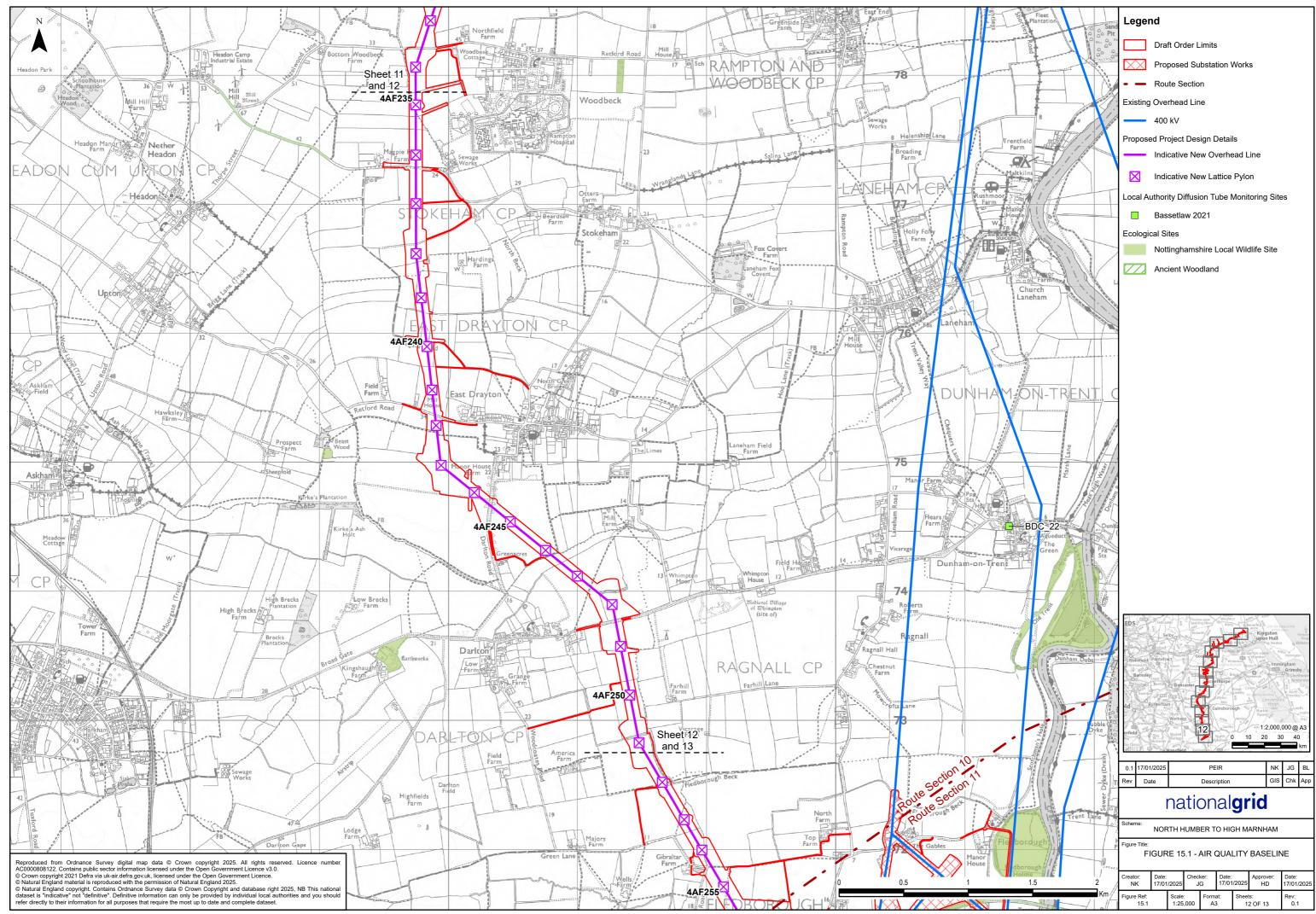
Document Path: C:\Users\natasha.kremis\OneDrive - AECOM\Documents\Projects\NH-HMPEIR\CH15_AirQuality\NHHM_PEIR_Ch15_AirQuality_20251015_Rev1.aprx



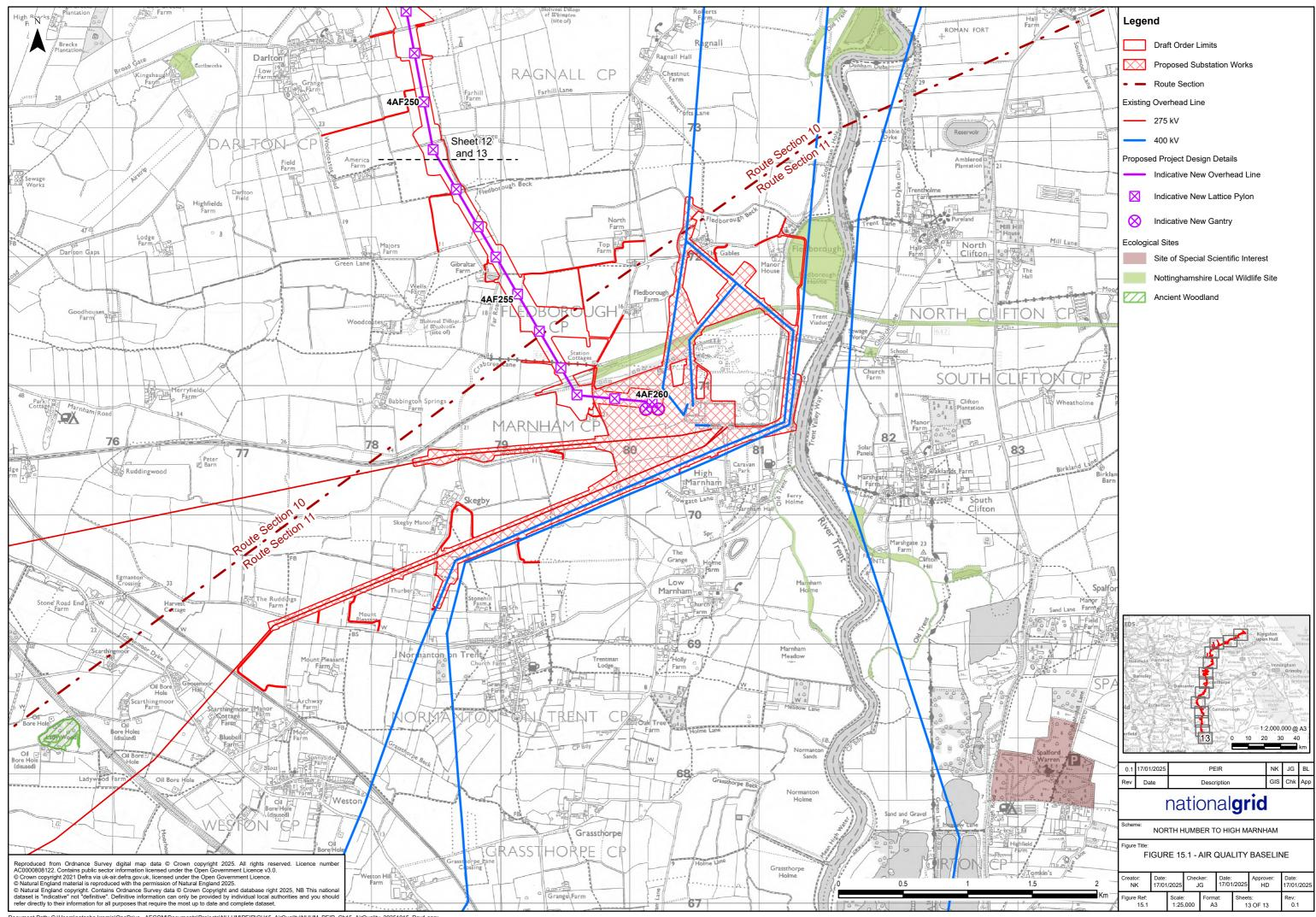


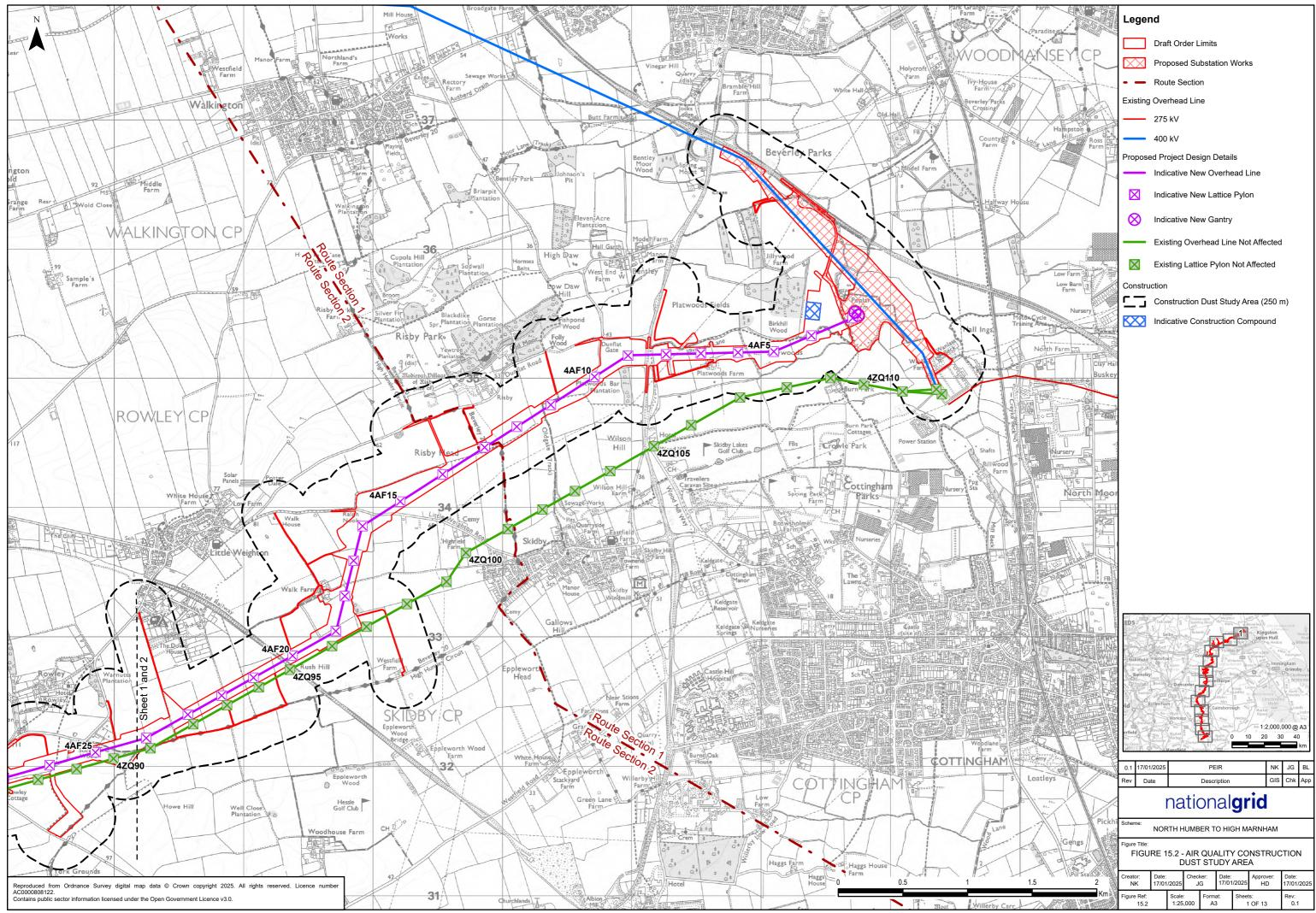


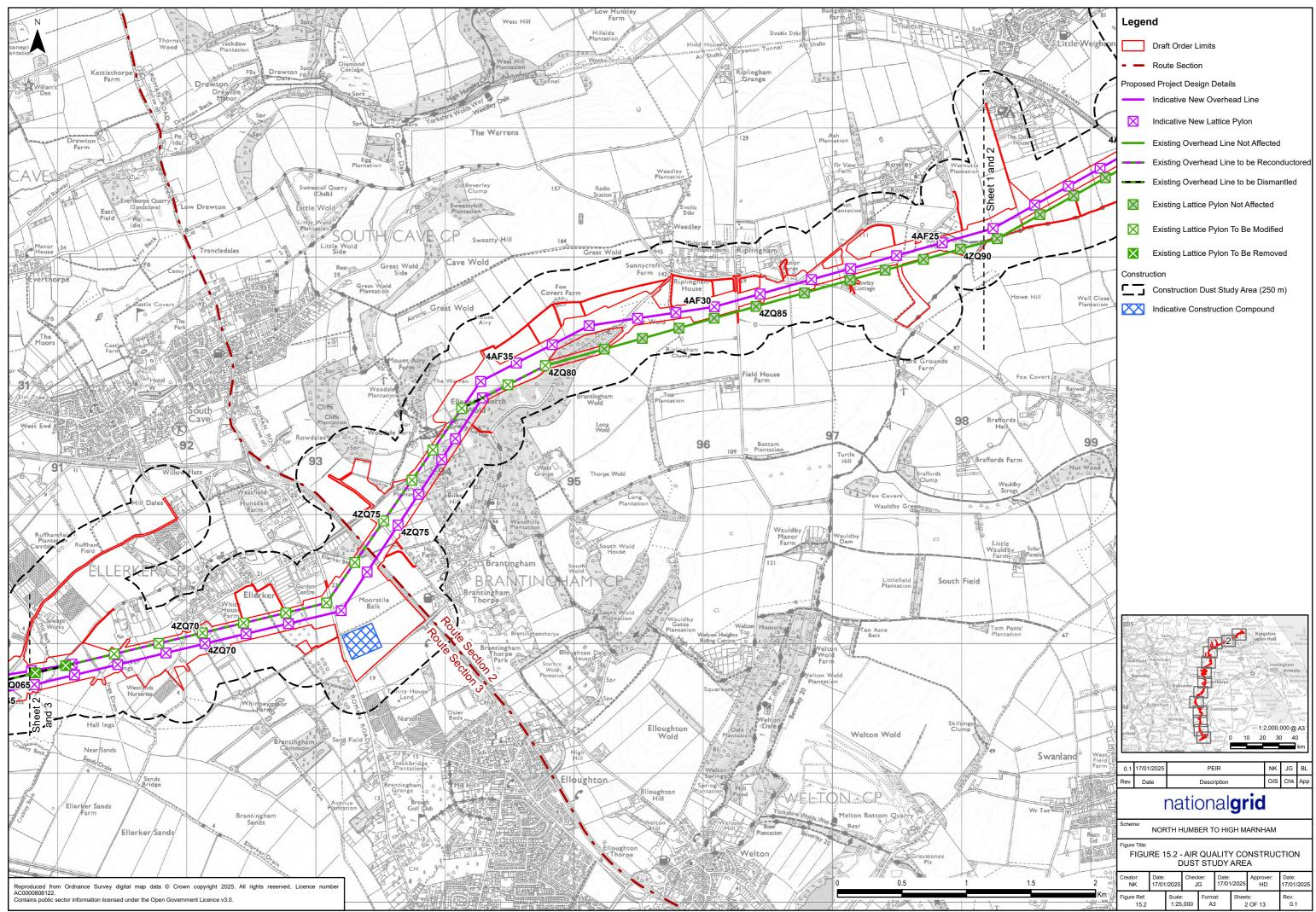
Document Path: C:\Users\natasha.kremis\OneDrive - AECOM/Documents\Projects\NH-HMPEIR\CH15_AirQuality\NHHM_PEIR_Ch15_AirQuality_20251015_Rev1.aprx

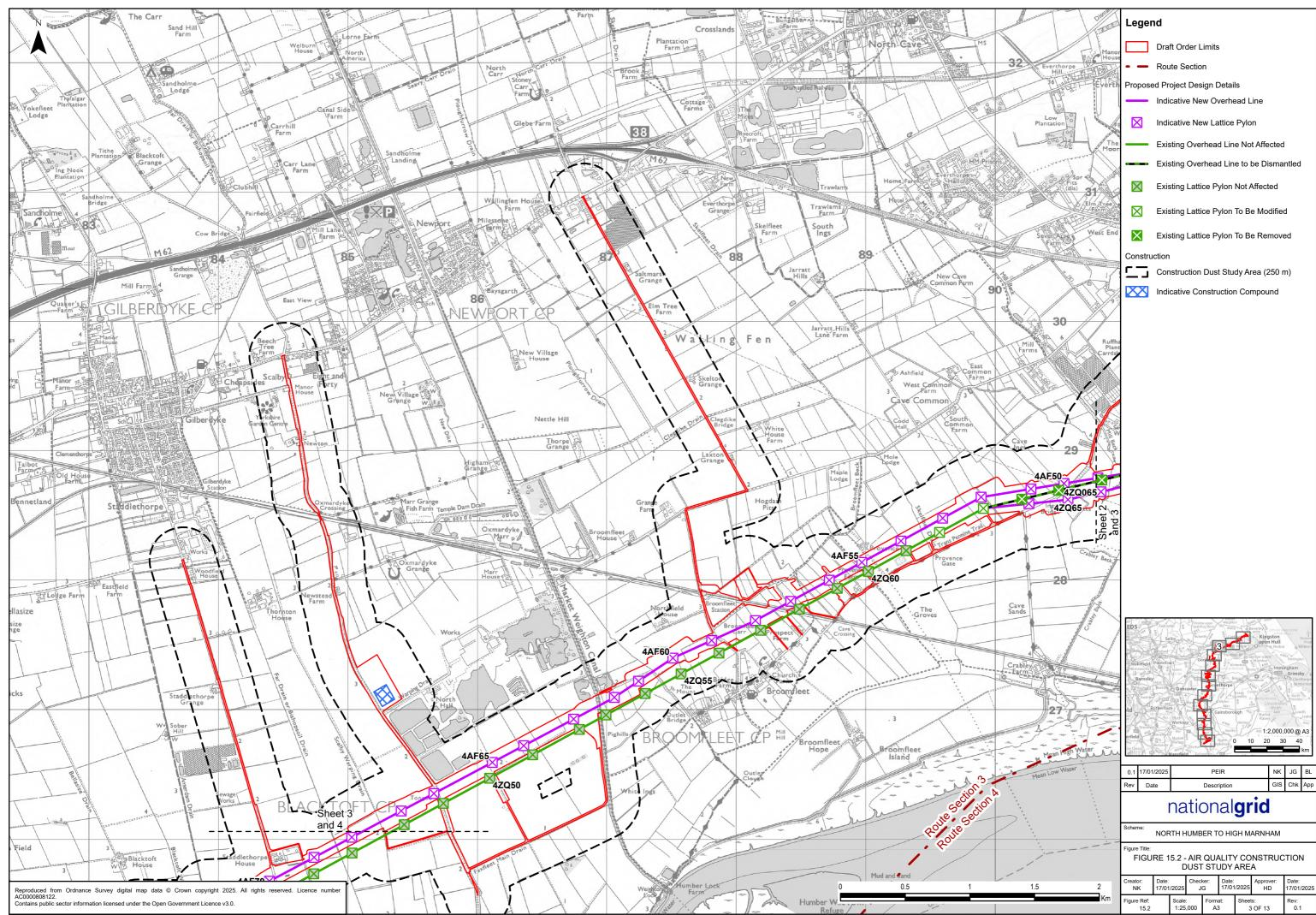


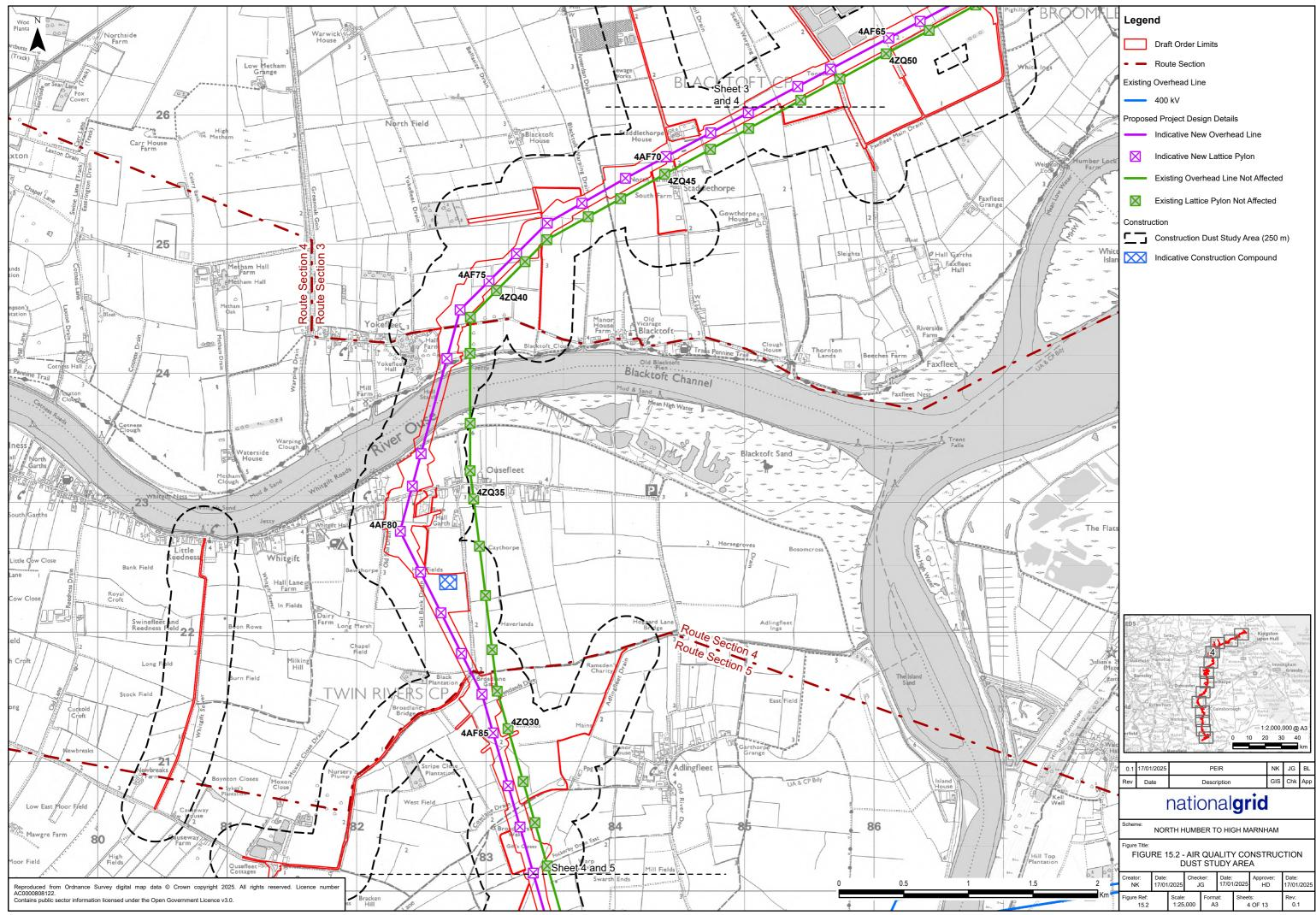
Document Path: C:\Users\natasha.kremis\OneDrive - AECOM/Documents\Projects\NH-HMPEIR\CH15_AirQuality\NHHM_PEIR_Ch15_AirQuality_20251015_Rev1.aprx

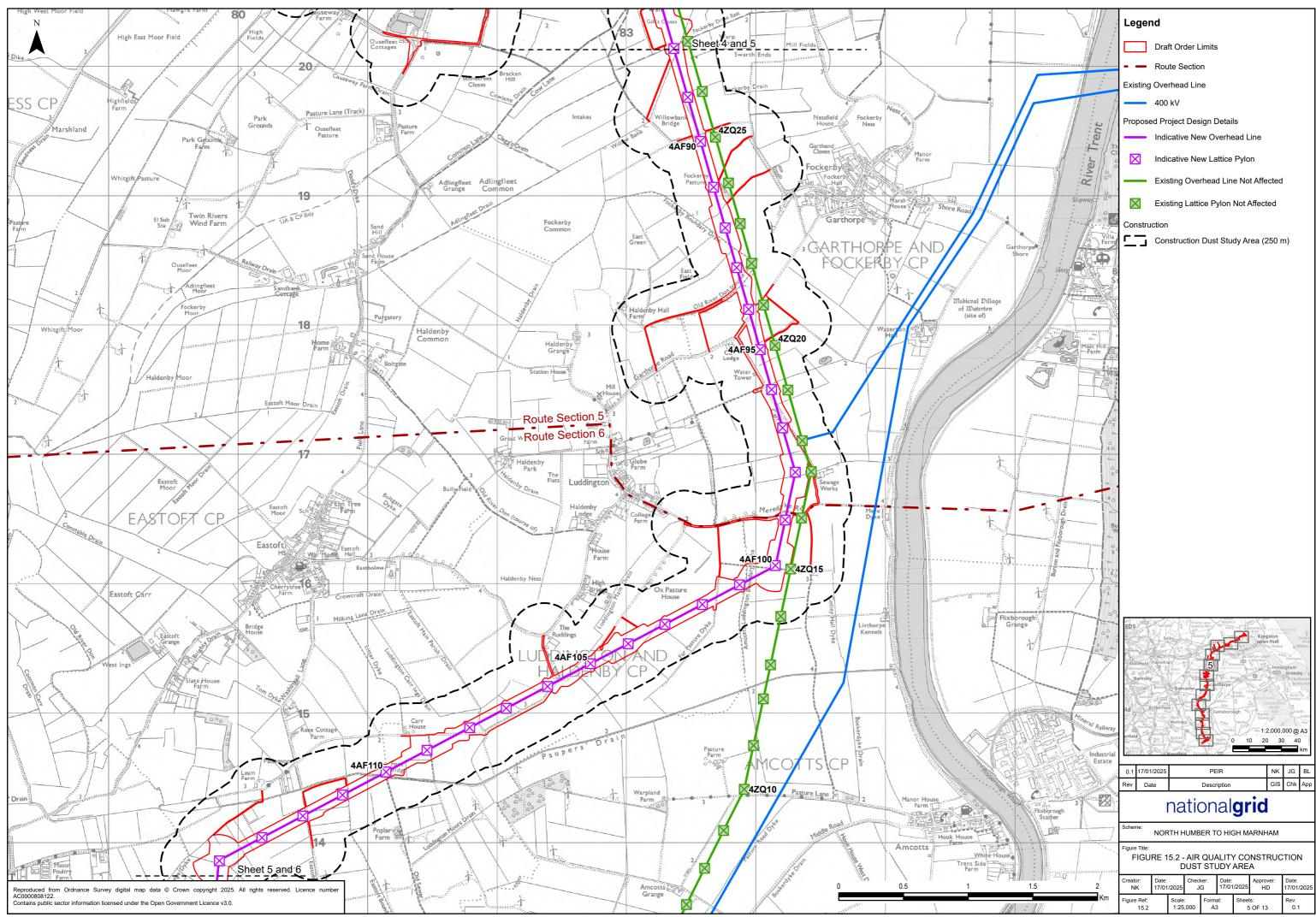




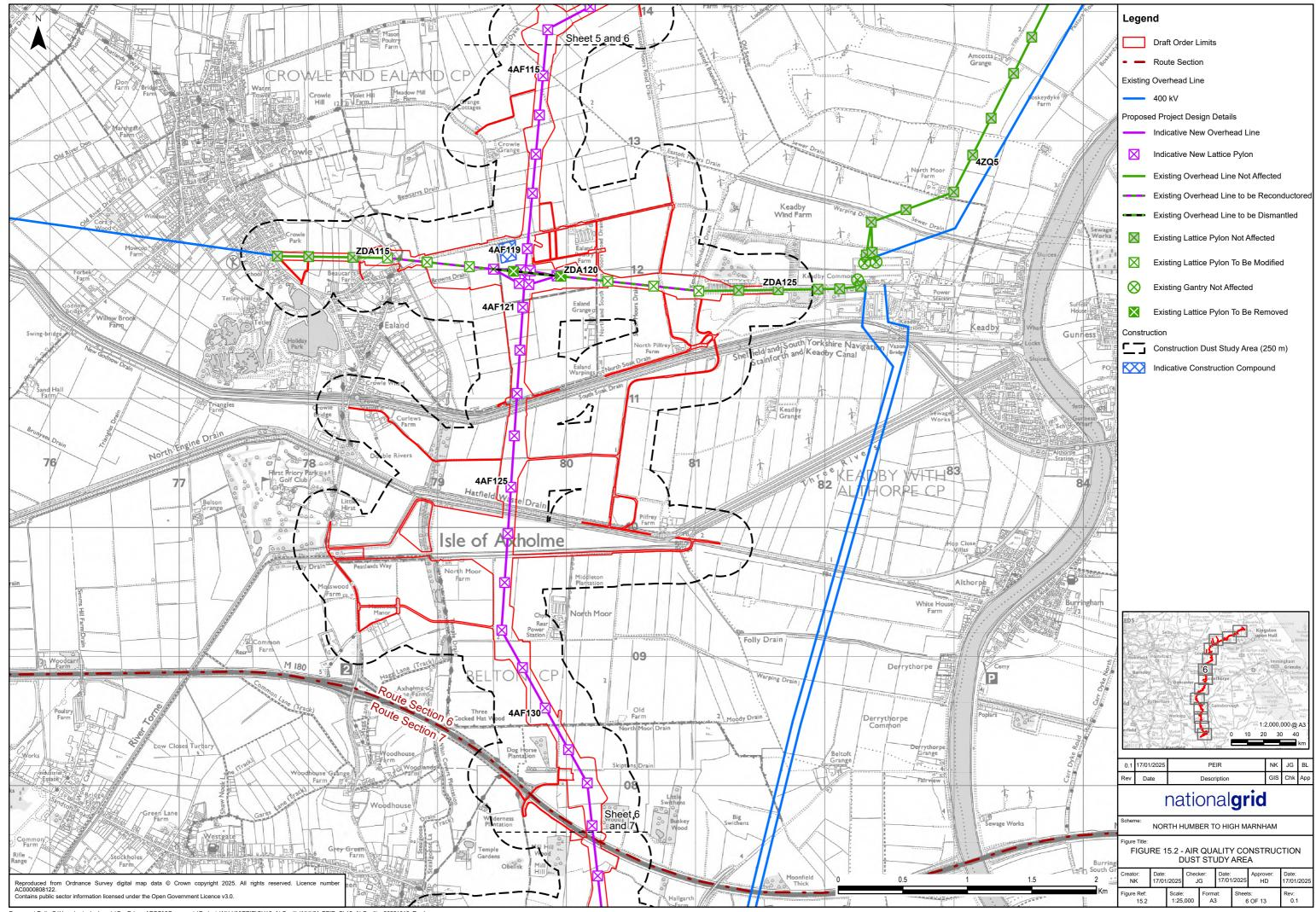


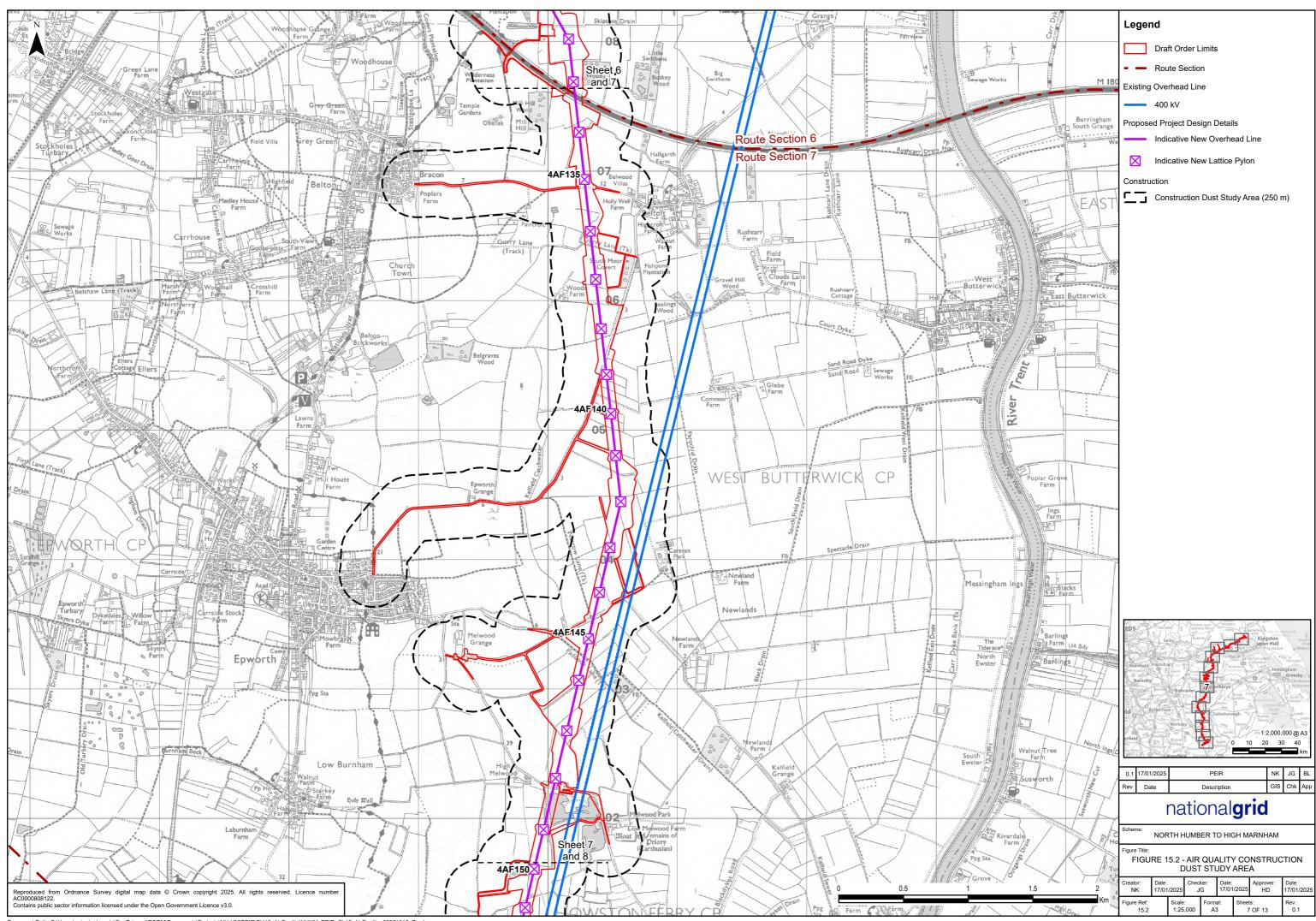




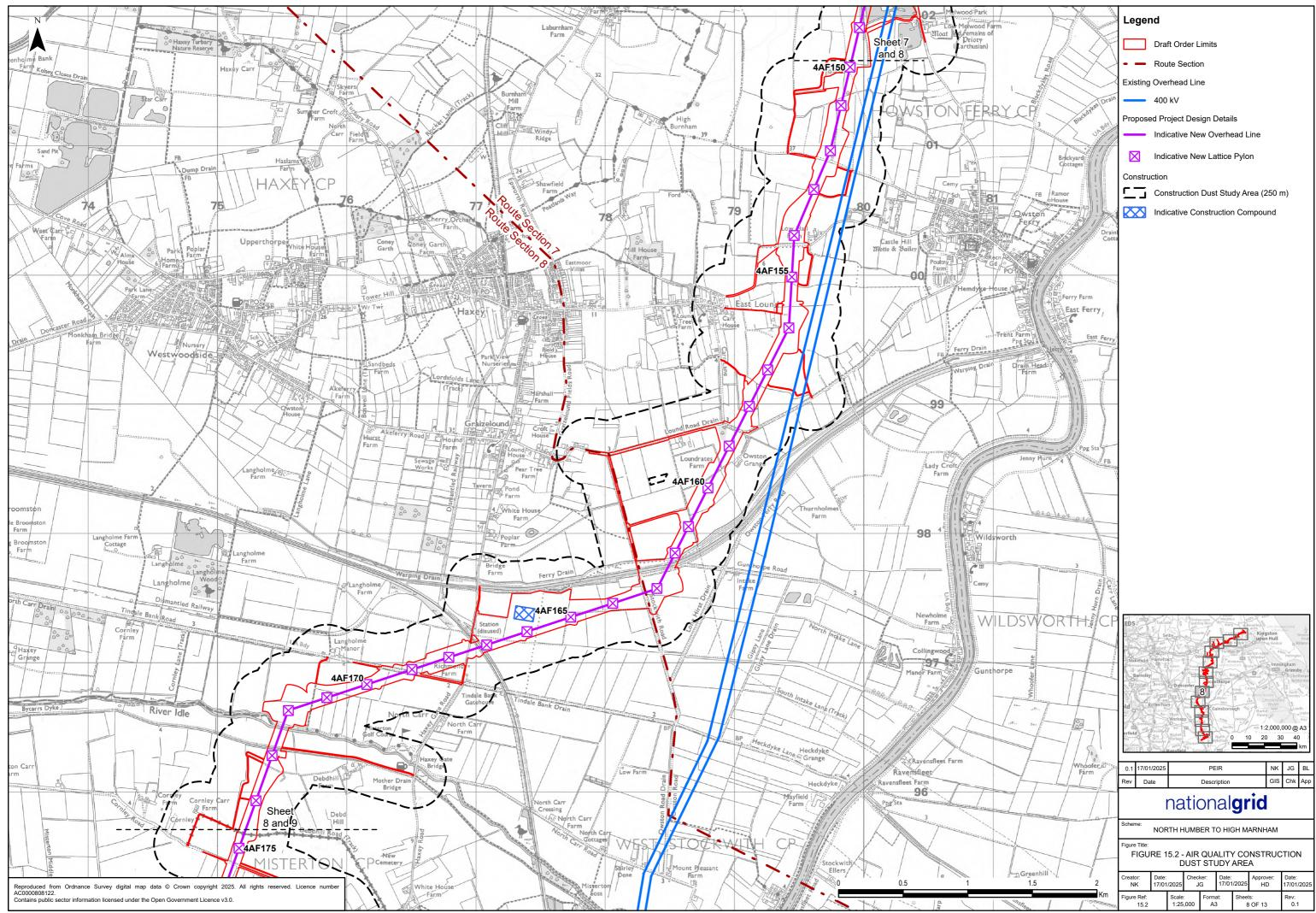


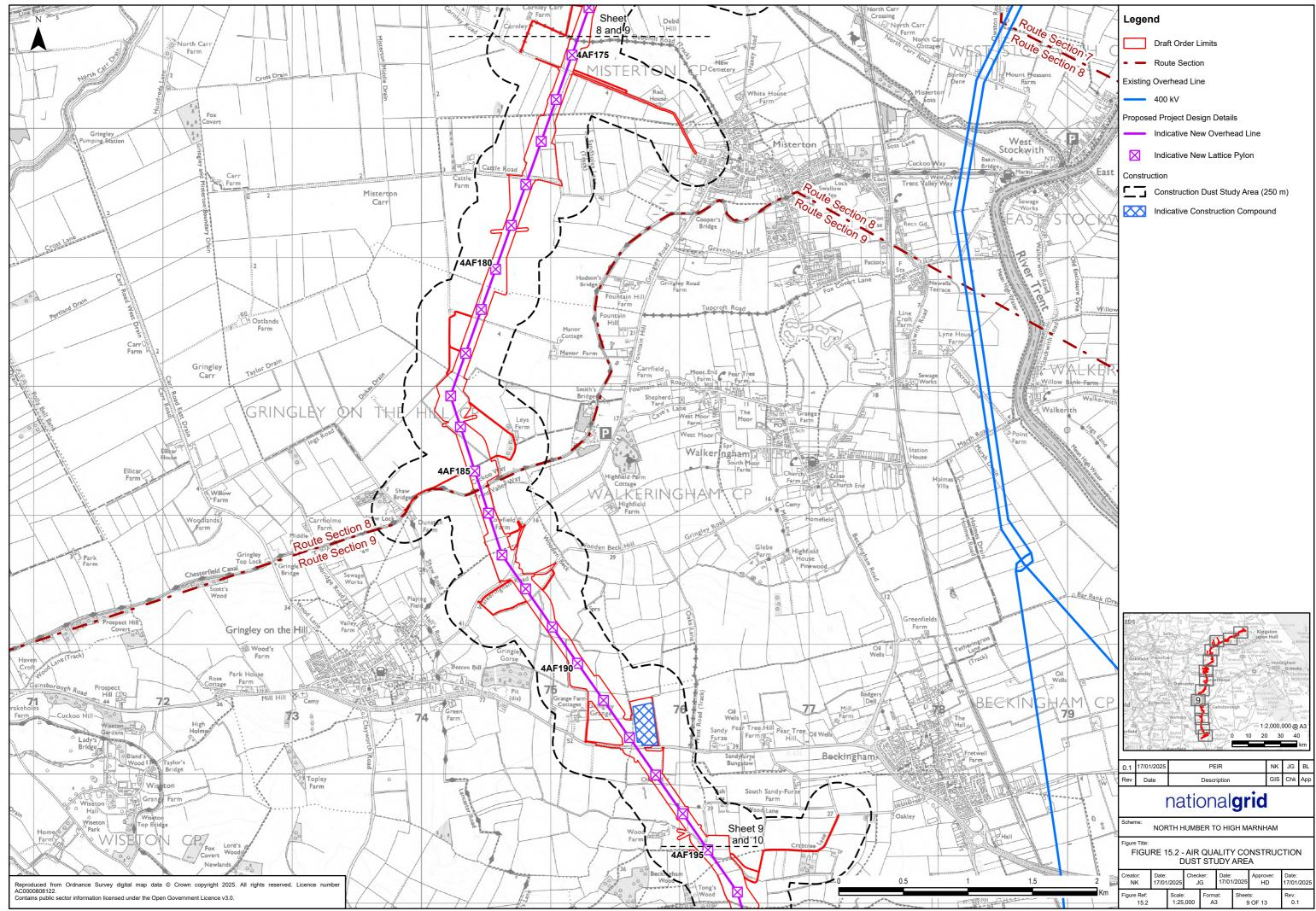
Document Path: C:\Users\natasha.kremis\OneDrive - AECOM\Documents\Projects\NH-HMPEIR\CH15_AirQuality\NHHM_PEIR_Ch15_AirQuality_20251015_Rev1.aprx

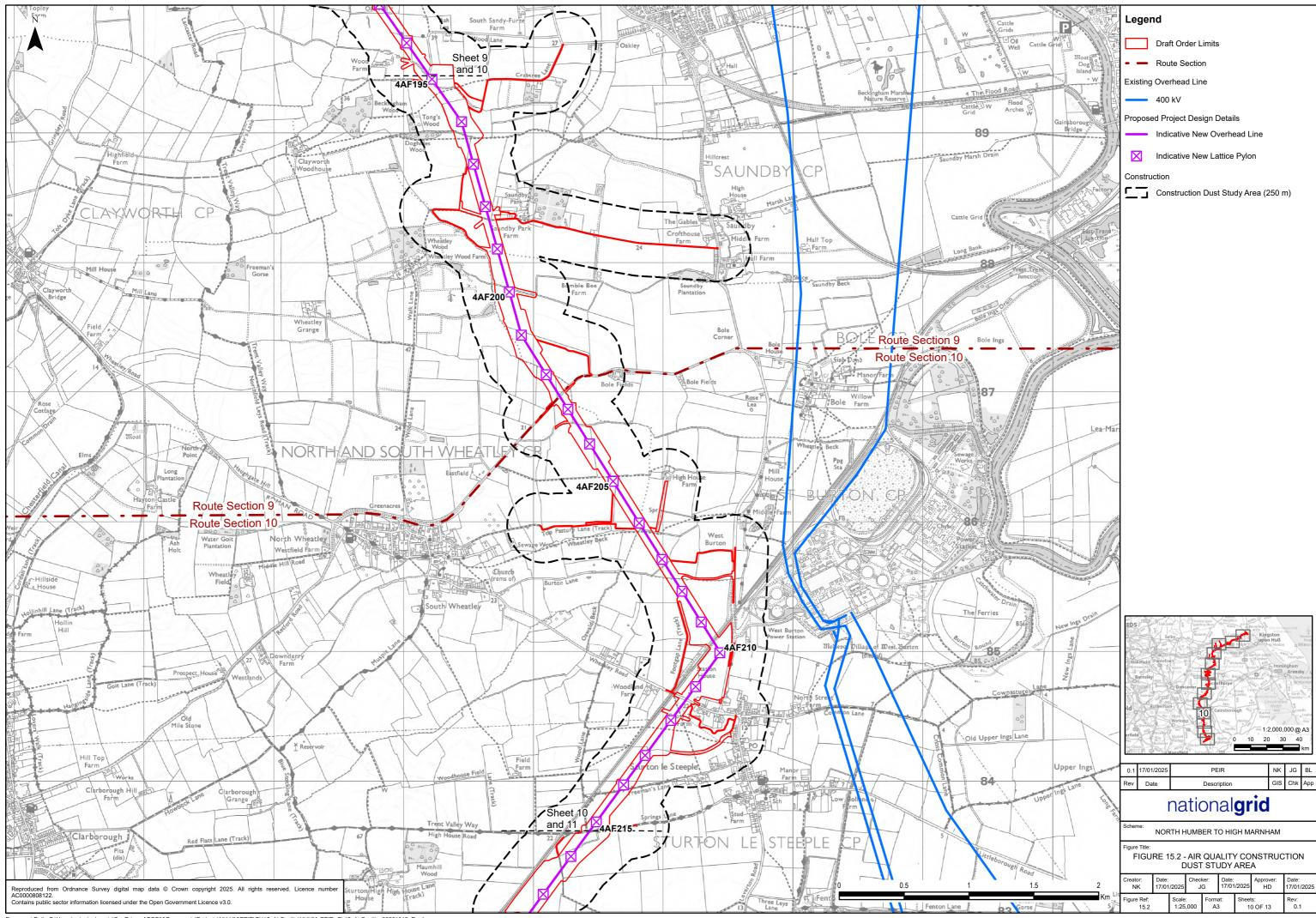


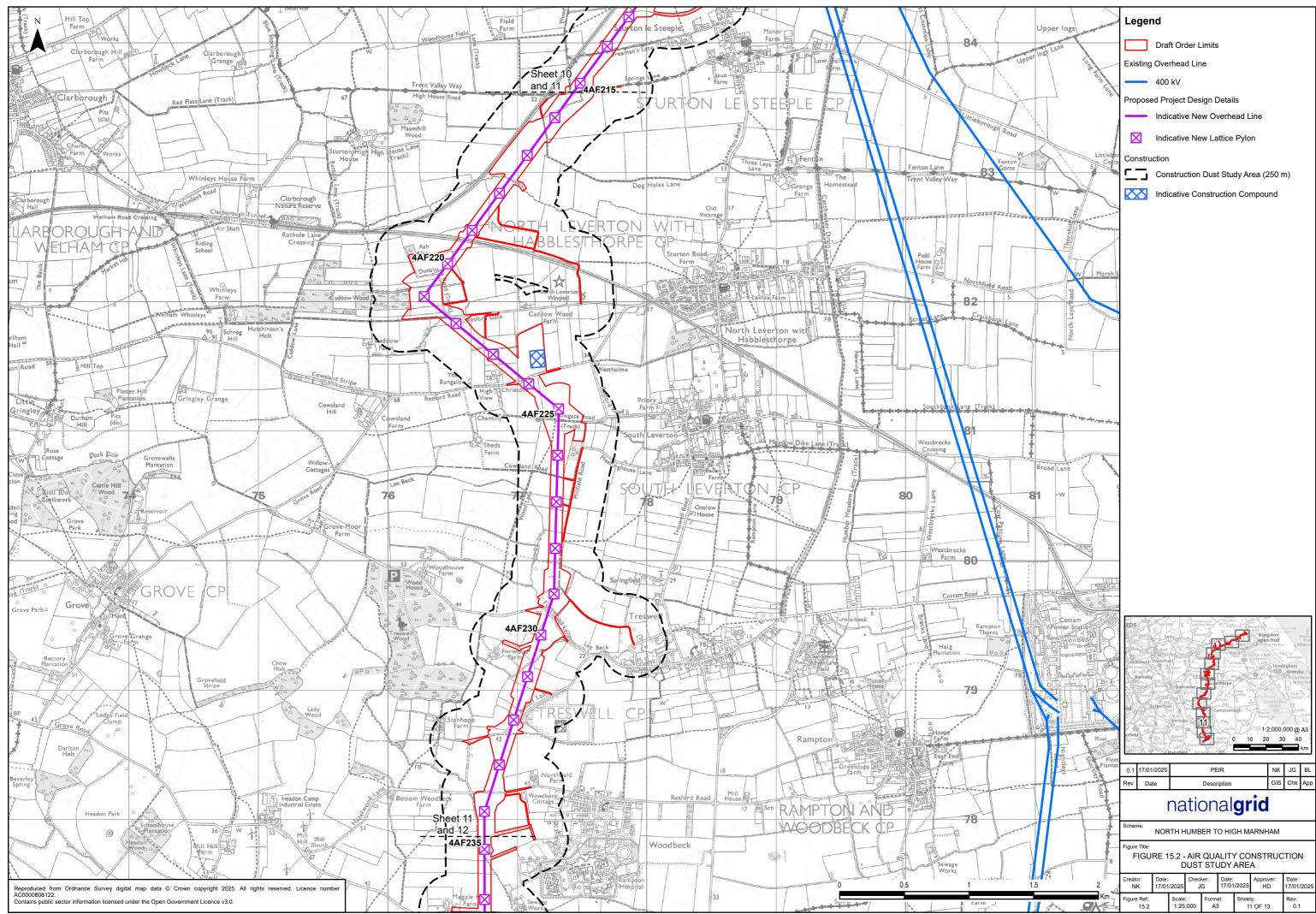


Document Path: C:\Users\natasha.kremis\OneDrive - AECOM\Documents\Projects\NH-HMPEIR\CH15_AirQuality\NHHM_PEIR_Ch15_AirQuality_20251015_Rev1.aprx

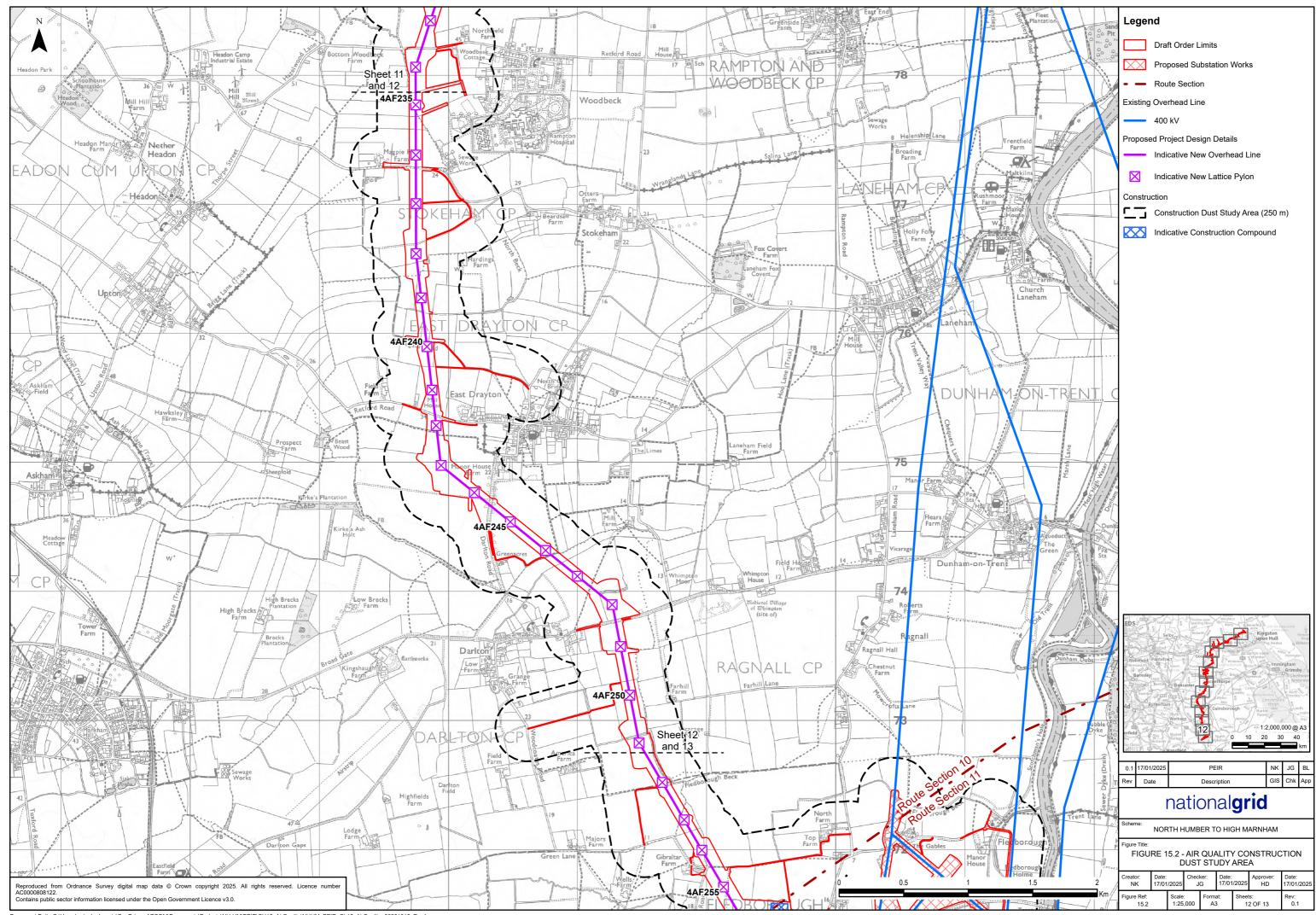








Document Path: C:\Users\natasha.kremis\OneDrive - AECOM/Documents\Projects\NH-HM/PEIR\CH15_AirQuality\NHHM_PEIR_Ch15_AirQuality_20251015_Rev1.aprx



Document Path: C:\Users\natasha.kremis\OneDrive - AECOM/Documents\Projects\NH-HM/PEIR\CH15_AirQuality\NHHM_PEIR_Ch15_AirQuality_20251015_Rev1.aprx

